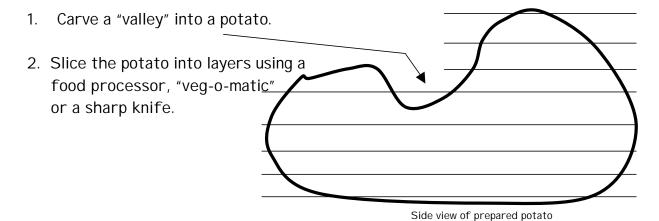
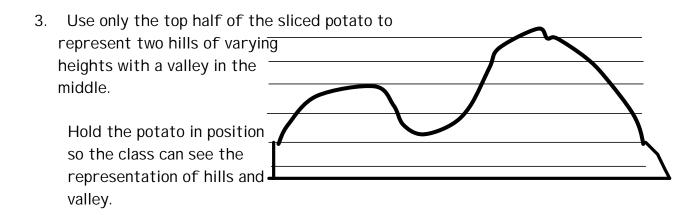
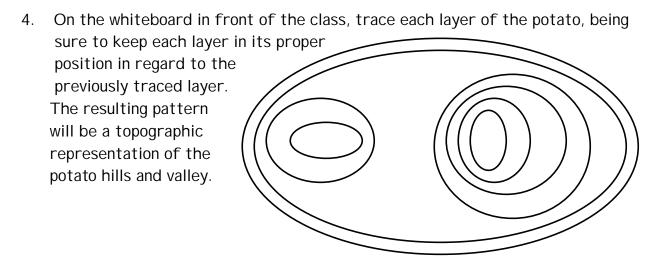
Reading and Understanding Topographic Maps - "Potato Mountain" - Appendix A







5. Point out how the contour lines represent steep slopes, gentler slopes, peaks, and lowland areas.